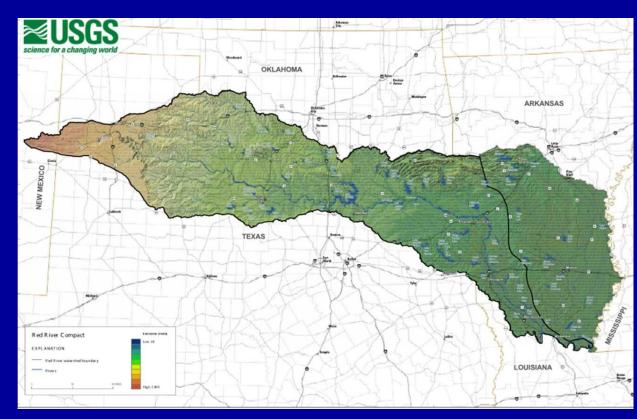
2022 MARAD Roundtable J. Bennett Johnston Waterway



RED RIVER WATERWAY COMMISSION Colin Brown- Executive Director Eric Gilmore – Marketing Director February 2021







- Begins as a small creek in eastern New Mexico
- Flows through 5 states: NM, TX, OK, AR, & LA
- 1,200-miles long
- 93,250 square miles of river basin (almost 2X the size of LA)
- 270-miles in LA
- 220 navigable miles from the Caddo-Bossier Port to Old River Lock on the Mississippi River

Red River Waterway Commission



Red River Waterway Commission

Chaired by LADOTD

Governed by 11 Additional Commissioners Appointed by the Governor

- Chairman Secretary Shawn Wilson, Ph.D. LADOTD
- Acting Chairman Troy Roussell LADOTD
- Mr. Jacques Goudeau Avoyelles Parish
- Mr. David Jones Bossier Parish
- Mr. Ronald Lattier Caddo Parish
- Mr. Randell Fletcher Grant Parish
- Mr. Paul Fleming Natchitoches Parish
- Mr. David Crutchfield Rapides Parish
- Mr. Michael Simpson Red River Parish
- Mr. Charles Greer At Large
- Mr. Michael Deville- At Large
- Mr. James Maxey At Large
- Mr. Versa Clark At Large



Red River Waterway Commission

FUNDING

- Ad Valorem tax based on value of property in the district
 - 2.34 mills (current).
- 65% Construction / Capital Outlay & 35% Operations and Maintenance (O&M)

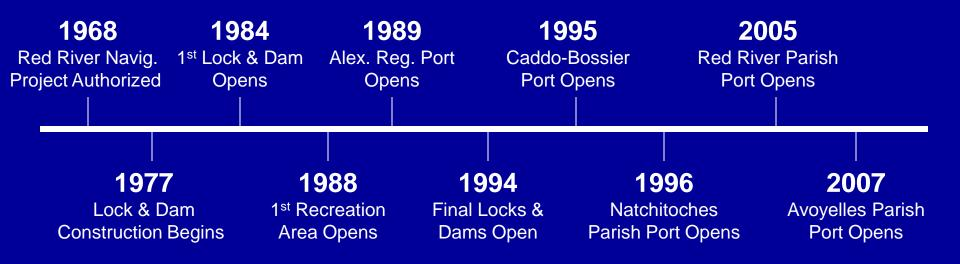
MISSION

- to acquire right of way for Red River Waterway project (currently own over 25,000 acres, most of which was acquired for project construction.)
- to work with Corps of Engineers to accomplish their mission to maintain authorized channel dimensions of the Red River as well as maintaining 24/7/365 lock operations.
- to promote economic development by developing recreation areas.
- to promote economic development through funding assistance to ports to assist in development of their facilities.
- to promote development of the Waterway by maintaining a navigable channel from port to river channel.

GOALS

- increase tonnage and economic development through port funding.
- gather support for, and promote, a 12' channel.
- continue development of recreation areas at appropriate locations.
- support Corps of Engineers in their civil works effort.

J. Bennett Johnston Waterway



J. Bennett Johnston Waterway

5 Lock & Dams

19 Recreation Areas (2 million visitors annually)

5 Public Ports

(Caddo-Bossier Port, Red River Parish Port, Natchitoches Parish Port, Central LA Regional Port, and Avoyelles Parish Port)

Private Terminals

▶• Shreveport-Bossier

Red River Parish Natchitoches

▶• Alexandria



▶ Avoyelles Parish

Gaddo-Bossier Port





• Development-ready

- 2,400 ACTES (Port Expansion Study Underway)
- 600' General Cargo Dock; 400' Wharf on Slack Water Harbor
- Immediate Access to major roadways (1-20, 1-49, & future 1-69)
- Comprehensive Rail Network
- Dual-Feed 138 kV Electric & Abundance of Natural Gas

Red River Parish Port



- Two Cargo Docks
- 30,000 square foot storage area
- 10 Miles from I-49

Natchitoches Parish Port



- 667 acres
- Transit shed
- Only slack-water port on Red River
- Cargo dock
- Wood chip loading facility


Gentral LA Regional Port





- Main Campus = 125 acres
- Bulk Container & Warehouse Facility
- General Cargo Dock
- Fertilizer & Grain Facility
- Petroleum Off-loading Facility
- Military Rotations for The JRTC at Fort Polk. 30+ barges each rotation. 1-2 annually

Avoyelles Parish Port



• Development-ready

- On the Atchafalaya River in Simmesport, LA
- 687 Acres with Dock

Cleco – Rodemacher III





1.5 mile conveyor1.5M tons of pet coke by barge

RED RIVER



ECONOMIC IMPACT OF THE RED RIVER WATERWAY

WATERWAY COMMISSION

BILLION

household

earnings

new

1965-2018

jobs created and supported

new business sales



7 Parishes Caddo, Bossier, Red River, Natchitoches, Grant, Rapides,Avoyelles 19 Recreation Areas 2 RV parks

11,500

50.6

BILLION

\$784.5

MILLION

8 MILLION TONS MOVED BY BARGE ANNUALLY

2 Million

visitors annually

in local and state taxes generated

Every \$1 of property tax collected generates...

over \$36 in new spending

J. Bennett Johnston Waterway 5 Public Ports 5 Lock & Dams 211 miles



ECONOMIC Benefits (all benefits in 2018 dollars)

IMPACT/BENEFITS	BASIC PROJECT	WITH GAMING
New Spending	\$14.4 billion	\$35.3 billion
New Business Sales	\$23.9 billion	\$50.6 billion
New Household Earnings	\$6.9 billion	\$14.5 billion
Jobs in 2018	4,741	11,506
New Local Govt. Taxes	\$373.3 million	\$784.5 million
Property Taxes Collected	\$394 million	394 million

Economic Benefits

Said another way...

Ignoring the impacts of casinos, for every <u>\$1</u> of property tax collected, the Red River Waterway region <u>generated</u>:

Over <u>\$36</u> in new state and federal spending

Over <u>\$61</u> in new business sales

Over <u>\$18</u> in new household earnings

J. Bennett Johnston Waterway Significant and Positive Economic Impacts

- Over \$2 billion invested by non-federal sources in projects on Red River. This slightly exceeds the federal investment.
- Water Compelled Rates The ability to bring down freight rates across the multimodal spectrum with the ability to use barge rates to compete with rail and motor transport. – Important for the USACE to consider as a benefit.



- Channel Dredging RRWC spent nearly \$3.4M in 2016, Over \$4M in 2019
- Port Dredging RRWC spent nearly \$1M in 2015-2016
- Oxbow Dredging RRWC spent over \$2M in 2015-2016, Over \$2M in 2019, \$1.5M in 2020
- Port Development RRWC has spent or committed over \$70M
- Recreation Development RRWC has spent or committed nearly \$60M



- Current Authorization is for 9' x 200' Channel
- September 2016 RRWC and RRVA submitted request as required by WRRDA 2014 Section 7001
- March 2017 Included in Annual Report
- October 2018 2018 WRDA Bill signed with Authorization for Feasibility Study
- Over 90% of the river is already 12'
- 12' Channel 2010 Study Funded by RRWC Shows a 4.6:1 B:C Ratio
- Deepening to 12' could result in 30% savings
- RRWC may consider a Section 203 Study

STATE OF LOUISIANA RED RIVER



WATERWAY COMMISSION www.redriverwaterway.com